Nizwa and the Omani interior



http://oman.embassyhomepage.com/oman_map_muscat_map_hotel_salalah_tourist_map_oman_road_map_suhar_tourist_map_sur_holiday_map.htm

Nizwa:

- One of the oldest cities in Oman
- The largest city in the Ad Dakhilia region
- About 700,000 people
- On the trade routes linking Muscat to the interior and to Salalah (on the Indian Ocian)


The interior of Oman is:

 very dry – luckily, Omanis developed a technologically and socially advanced system of irrigation known as the falaj

 full of forts – often Nizwa was the seat of power

relatively conservative, an Ibadi Islamic center

Nizwa from atop the Nizwa Fort






Dates: an important product



Falaj: an ancient irrigation channel, so well-designed that it is still in use



Nizwa's Friday animal market




a "small" section of Lulu's Hypermarket, Nizwa's enormous



Al Rustaq Fort



Southeast of Nizwa, Wahiba Sands is so spectacular that even the locals want a photo op!



Your mission for today:

Learn more about Nizwa and its environs in order to understand the lifestyle and culture.

And interview people who knew the victim in order to identify possible suspects or witnesses:

- Younis John's friend and fellow history buff
- Ahmed Amira's cousin
- Abdulaziz local date farmer
- Jason a graduate student/researcher from the U.S.
- Abdullah local musician, originally from Zanzibar